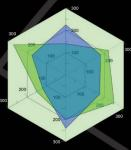


Software Just as Reliable as You



Grapher™ 2D & 3D Graphing




Surfer®
Contour &
3D Surface Mapping




Voxler® 3D Data Visualization



MapViewer™ Thematic Mapping & Spatial Analysis



Strater®Well Log, Borehole &
Cross Section Plotting



Didger®Digitizing &
Coordinate Conversion





POWERFUL MAPPING

Propelling You to New Levels of Productivity

In a world packed with roadblocks, rules, and limitations, Surfer has none. It empowers your innovative ability to get the project done right, efficiently and effectively. Use the most powerful, flexible, and easy to use contouring and 3D surface mapping package available. Best Seward, Alaska USA of all, Surfer is Watershed affordable!

9

Mount Marathon

RESURRECTION BAY standards in visualization! Surfer's allencompassing customization abilities make it easy to create informative maps. Detail every aspect of your map from watersheds to city streets to surrounding elevations like the above map of Seward, Alaska.

> from any previous Upgrade only \$229 version

Exceeding Expectations

"I am very impressed with the ability of **Surfer**... It is far better than any other system that I have seen."

> Fred Robins, Geological Consultant Brisbane, Australia

"**Surfer** is by far the best software product I have ever used...l gave a presentation of **Surfer's** capabilities to fellow co-workers and got a standing ovation. It sells itself."

> Barry Duncan, Senior Associate Geologist Syncrude Canada Ltd.

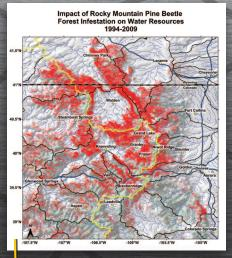
"Short learning curve, user friendly, capable to manipulate millions of XYZ data points and many new file exchange formats are features which make **Surfer** the leading software for science and industry."

Kyi Htun

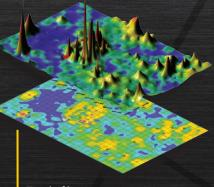
"Thank you very much for the copy of **Surfer.** My life just got a little bit easier."

Neil D. Sharp

Surfer® 11-only \$699



Don't be intimidated by difficult data sets. This map was created using ten different data sets in more than five different coordinate systems. Surfer works seamlessly with all your data.



Tired of boring maps ruining your presentation? Add excitement and wow your audience with Surfer's endless display options. Your data never looked so good.

Maps in Seconds

Don't let difficult software programs stress you out. Presentation-quality maps are a click away with Surfer. Surfer can massage your data in many ways to achieve the exact output you want and this outstanding program will quickly interpolate your XYZ data into useful, functional maps. Your data will be represented at its best when Surfer is doing the job.

Distinctively Different

When it comes to maps, settle for nothing less than what Surfer delivers. Surfer accurately transforms your data into spectacularly colorful and informative maps. Extensive customization options are at your fingertips for complete control over your map's final display. Overlay or stack maps then scale, tilt, or rotate for the best data presentation possible. All aspects of your map are logically organized and readily accessible for one-click editing.

Command Performance

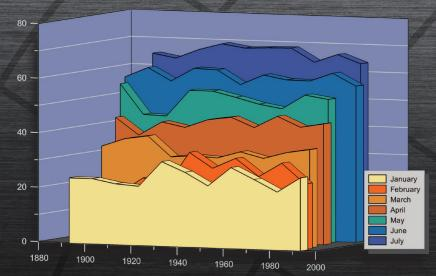
Surfer picks up where other software packages leave off. Utilize the most extensive set of gridding methods and gridding parameters when you use Surfer to create your highprecision maps. You'll be blown away by the speed at which Surfer interpolates your regularly or irregularly spaced data and the resulting map will amaze any audience. Surfer's gridding capabilities are so robust, they are world renowned.

Don't Take Our Word for It! Download the Free Demo Today 2

POWERFUL GRAPHING -

Seal the Deal with the Ultimate Graphing Package

Don't compromise on graphing packages. Your data deserves the best and Grapher delivers only the best. Grapher is the ultimate graphing package available on the market. Discover how this easy to use, powerful, and dynamic program will present your information in a clear and concise manner. You will be creating superior and professional graphs within minutes and in no time, you'll be ready to seal the deal.



Exceeding Expectations

"I tell people if you can visualize a plot, you can make it with **Grapher**."

> Eric Tappa, Earth & Ocean Sciences University of South Carolina

"Grapher is a very powerful piece of software." Brent Dreyer, Direct Services, Inc.

"Grapher is a fixed part of my life these days - for work, research, and personal matters. I recommend it to anyone who will listen!"


Stephen Ross, Japan

"Grapher is such a fantastic program! People always ask our group how we did our graphs, and we show them **Grapher**. They see it working and go away to buy their own copy."

Sally Finora Norman B. Keevil Institute of Mining Engineering

"What really buys me is the exceptional quality of figures achievable (everyone could achieve) with Grapher."

> Igor Yashayaev Bedford Institute of Oceanography, Canada



Transform your graph into an international sensation. All aspects of your Grapher plot support international font so nothing is lost in translation.

Grapher™9 only \$349

- Represent your data at its best with over fifty unique 2D & 3D graph types.
- Difficult decisions are easy with **Grapher's** numerous statistical analysis tools.
- Don't waste time repeating the same process over and over. Utilize Grapher's automation feature and simplify your life.
- Transform your presentation or publication into a memorable experience when you use Grapher to display your data.

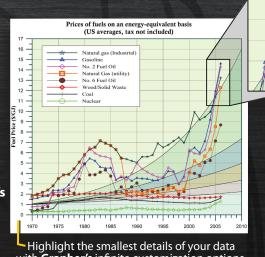
Don't Work Hard, Work Smart

Unless you find something to do the work for you. Let us introduce you to the Grapher Wizard which does just that. This powerful feature will create your perfect graph in minutes so you can move on with your day and focus on more important things, like the upcoming presentation for your potential promotion.

Unlimited Possibilities

The possibilities are endless when you have Grapher working for you. Let your imagination run away with **Grapher** and create informative graphs that highlight all important aspects of your data. Grapher will create the most descriptive, understandable, and appealing graphs, ready for publication.

from any previous Upgrade only \$119

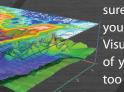


with Grapher's infinite customization options.


Let Grapher Work for You! **Demo It Today**

Ditch the 2D World & Power Forward into 3D Data Visualization

Blow away the competition with Voxler's powerful 3D rendering and visualization features. Voxler takes your raw, complex data and models it in a rich, interactive, 3D visual environment. Display your data in an unprecedented variety of 3D images that are



sure to impress even your harshest critic. Visualizing the depths of your data is almost too easy with **Voxler**.



Enhance your 3D volume model with vibrant colors to display the concentration of a dissolved solid.

You worked hard gathering your data so why settle for a yawn-worthy graphic? Voxler's graphical output will amaze your clients and set you light years above the competition.

from any previous Upgrade only \$159 version

Exceeding Expectations

"I purchased **Voxler** and I cannot be happier! It's a wonderful product and I'll be using it very often."

> Jaime Hincapié Geophysics Director, CIGMA Radar Houston

"Overall, a great piece of software...The abilities to rotate displays and adjust transparency are awesome."

> Gary Rice, President GeoFrontiers

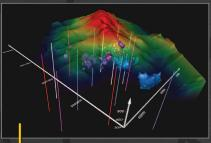
"**Voxler** looks like your crowning achievement. A great product. Well done!"

> Bill Knight Computational Fluid Dynamics Professional


"I'm enthusiastic about **Voxler**! Nice layout, fast runnina."

> Dr. Niels Hartog, Research Fellow University of Waterloo

See for Yourself! Download Your Free Demo




You know the saying, "A picture is worth a thousand words," so sit back, relax, and let Voxler do the talking.



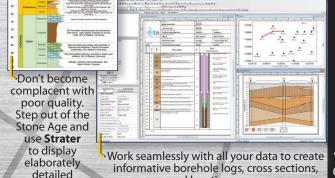
Simplify your decision making process by fully visualizing your well data in 3D so you can analyze and interpret every aspect.

View your data right down to the finest detail. No information is lost when Voxler is in control.



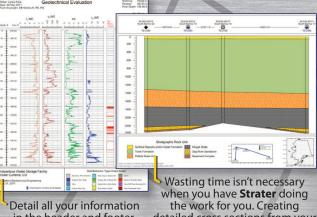
Eliminate Subsurface Uncertainty **Strater** provides the answers to all your subsurface

guestions. When viewed in **Strater**, your data becomes crystal clear and easy to understand. Your subsurface analysis skills will be sought after when you utilize Strater's unparalleled well log and borehole plotting tools. Set the bar at your next meeting with Strater.



from any previous only \$149 version

and location maps.



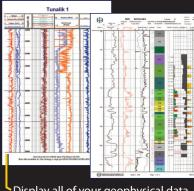
in the header and footer, such as well number, driller, location, and drilling method.

boreholes.

detailed cross sections from your well data is a snap.

Strater® 3-only \$449

Order online at www.GoldenSoftware.com



Display all of your geophysical data using **Strater**. Simply import your LAS files and use curves to display caliper, gamma ray, RHOB, NPHI, sonic, and other point data.

Communicate all your information in one view using several different log types for a comprehensive report that is sure to make an impression.

Exceeding Expectations

"I use it a lot in my consulting work to Oil & Gas companies. Strater is able to load LAS files very quickly and it is very useful having a software product that can read Excel and Access files with no fuss!"

> Jeremy Setter E.ON Ruhrgas UK E&P Ltd.

"I'm loving **Strater**! It does everything we need it to do."

> Vladimir B. Zivkovic Zivkovic Geophysical Investigations

"My sincere compliments for your work with **Strater**. I have been working with **Strater** for two months delivering a daily report, sometimes I made it in the forest, sometimes in a running pickup and **Strater** never let me down, it always works!"

> Guillermo Chavez **Enel Geonica**

Test Drive Strater! Download the Demo

Gamma, SP, Callper (CARP) 20 (CAP) 20 (CAP) 30 (CAP) 30 (CAP) 40 (CAP) 30 (CAP) 40 (CAP) 30 (CAP) 40 (CAP) 40

Didger will enhance any software arsenal. Dynamically digitize any map, graph, aerial photo, site map, or printed image regardless of size. **Didger** will easily import and calibrate this well log and digitize the log information before exporting to any file format you choose.

Exceeding Expectations

"I found **Didger 4** provides other functions that allow me to accomplish some tasks easier...I am enjoying using it."

Sonja Mathisen



Impress your peers. **Didger** will transform you into a digitizing, georeferencing, reprojection, tiling, and mosaicking master in no time.

Don't Wait!

Download the Free Demo

Amp Up Your Geoprocessing Toolbox



Don't let digitizing slow you down. There has never been a more comprehensive, powerful, all-in-one software solution with robust digitizing, georeferencing, reprojection, tiling, and mosaicking features. Get rid of those dusty paper maps, graphs, and photographs and use **Didger** to precisely convert those ancient artifacts into a dynamic and modern digital format. **Didger** creates new maps from the ground up or edits any imported map, drawing, image, or data set for quick map or data overlays, data viewing, and projection conversions.

Upgrade

from any previous version

only \$129

Stay in Control

Tablet, GPS, automatic or manual digitizing options are yours for the choosing.

Save Money

Didger gives you free USGS topo maps & aerial photos.

Don't Settle

An infinite number of projection & datum transformations are at your fingertips.

Work Easy

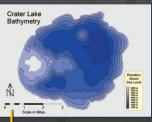
Download TerraServer imagery, digital raster graphics (DRG) & orthophotos directly from **Didger**.

Didger® 4-only \$389


All the latest info available at www.GoldenSoftware.com

Master Your Data

MapViewer makes the most of each and every one of your data points. This powerful thematic mapping and spatial analysis software package allows you to easily produce publication-quality maps, but it doesn't stop there. **MapViewer** also provides the tools to visualize and analyze the geographic distribution of your data so you can make the right decision, every time. Marvel at **MapViewer's** extensive features to produce the most elaborate and visually appealing maps.



Enliven boring reports when you use **MapViewer** to display your data.



Don't be discouraged by multiple variables.

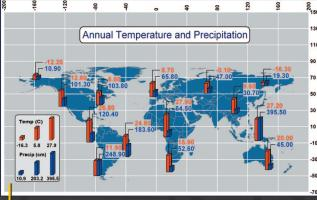
MapViewer handles them with ease.



The possibilities are limited only by your imagination. If you can imagine it, **MapViewer** will d<u>o</u> it.

MapViewer™ 7

Upgrade from any previous only \$79



Enlighten your audience with comprehensive maps. The most complex data sets are no match for **MapViewer's** powerful features.

Exceeding Expectations

"MapViewer meets or exceeds its competition in terms of available cartographic techniques."

Joshua Comenetz, Geospatial Solutions

"I regularly promote **MapViewer** in workshops because it is so much easier to teach and use than most other mapping software that is available."

Martha Sharma, National Cathedral School

"Yet another demonstration of Golden Software's singular ability to produce user-friendly, efficient and effective spatial/map presentation software."

John Cooper, Armindo Tama Perkasa, Abadi PT

"It is a wonderful, user-friendly product."

Baojin Zhao (PhD.) Professor of Geology, Univ. of Fort Hare, S Africa

Tackle Your Data Today!

Download the Free Demo

Contact Us

Golden Software Corporate Office: 809 14th Street

Golden, CO 80401-1866 USA

Business Hours:

8:00 am to 5:00 pm MT

Monday through Friday

(excluding US holidays)

www.GoldenSoftware.com

Phone:

1-800-972-1021 or 303-279-1021

ext. 1 Technical support

ext. 2 Order information

ext. 0 All other inquiries

Fax:

303-279-0909

Email:

General Information

info@goldensoftware.com

Sales

sales@goldensoftware.com

Product Support

surfer@goldensoftware.com

grapher@goldensoftware.com voxler@goldensoftware.com

strater@goldensoftware.com

didger@goldensoftware.com

mapviewer@goldensoftware.com

"Thank you for your promptness, but not surprising considering the great service I have gotten in past years." Mindy Brugman Revelstoke BC. Canada

Free Technical Support

We are here for you. Whenever you have questions, consult the easy to read quick start guide, consult the dynamic help within the product or browse our 24-hour resources online at www.GoldenSoftware.com:

- Support Forums
- Product FAQs
- Knowledge Base

For additional help, Golden Software offers live technical support available Monday through Friday—always free to all users. In no time, you'll be a software expert.

"Golden Software is in a class all its own. Your software is outstanding. But, what I really appreciate is when I have a problem, in a matter of minutes I can get a friendly, live, competent technician on the phone. Who else offers that service in this day and age?"

Paul Lundegard, Ph.D.
Environmental Geoscientist

Great Software Since 1983

Golden Software has grown to be the leading provider of scientific graphics software in the world. Our customers include researchers in mining, engineering, and medicine, as well as thousands of applied scientists and engineers. Over 250,000 software licenses have been sold to date and our products are in use in 185 countries and on all seven continents!

We strive to keep you happy by providing the best technical support offered anywhere. 99% of our technical support phone calls receive an immediate response by one of our expert software support engineers. Of course, all technical support is <u>free</u> with the purchase of any Golden Software product.

New products are under development at all times, so expect Golden Software to continue supporting your scientific graphics needs.

Thank you for your interest in our software and we look forward to exceeding your expectations!



Order Today

Shinning Address

Don't be left behind. Purchase any Golden Software product and see how easy it is to visualize your data. We offer a 30-day money back guarantee knowing our products will surpass any competitor.

Place your order today through our secure online order form at www.GoldenSoftware.com. If you choose to download, you will receive download instructions within 2 business hours and shipping charges are waived. In no time, your data will be ready for publication.

All product packages include the program license, quick start guide, free technical support, and free program updates.

Name	Cor	npany		
Street Address (Do Not use PO B	ox)			
	Country			
PhoneFax				
☐ This is a new address. Please update				
Products Gurfer 11 Grapher 9 MapViewer 7 Didger 4 Strater 3 Voxler 3		\$349 _ \$249 _ \$389 _ \$449 _	\$\$ \$\$ \$\$ \$\$	Ł
Upgrades (Requires a serial numbe Surfer 11serial # _ Grapher 9serial # _ MapViewer 7serial # _ Didger 4serial # _ Strater 3serial # _ Joxler 3serial # _		\$229 \$119 \$ 79 \$129 \$149	\$\$ \$\$ \$\$	
Shipping Charges Within the U.S. UPS 2nd Day \$15 Outside the U.S. First Item \$40 Each Add'l Item \$20	Shipping Total Colorado residents, add Method of Payment Check/Money Ord Visa MasterCar	d 7.6% sales tax t er Enclosed (U.S.	\$	
Or, for faster service, place your order online at www.GoldenSoftware.com today!	Card # Exp.Date Signature Name as it appears of	Security Co	ode	
	Prices subject to change v	vithout notice.		10

